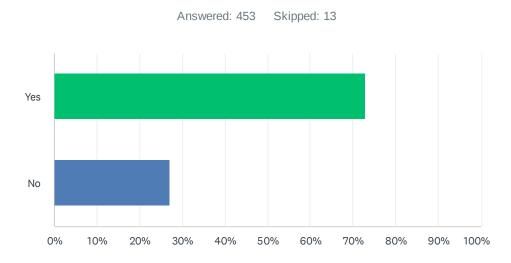
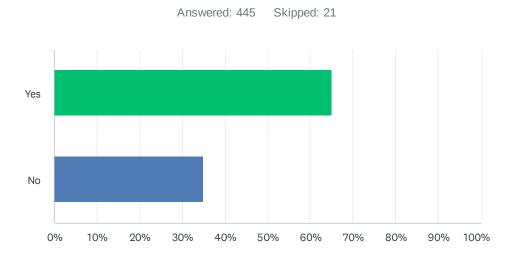
Q1 On Main Street from Somersville to the center of town



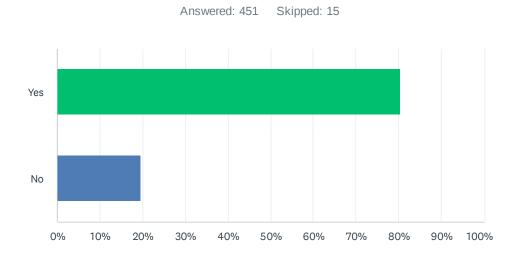
ANSWER CHOICES	RESPONSES	
Yes	72.85%	330
No	27.15%	123
TOTAL		453

Q2 On Pinney Road, connect the sidewalk on Pinney Road at the intersection of Billings north to the sidewalk on Maple Street.



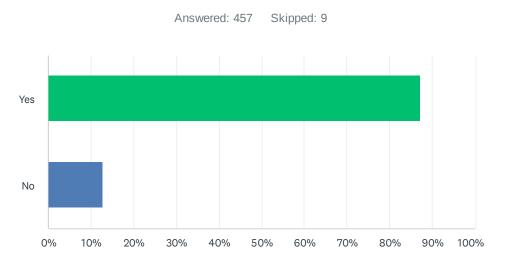
ANSWER CHOICES	RESPONSES	
Yes	64.94%	289
No	35.06%	156
TOTAL		445

Q3 On Vision Boulevard (School / Library complex) from Maple B. Avery Middle School to the High School:



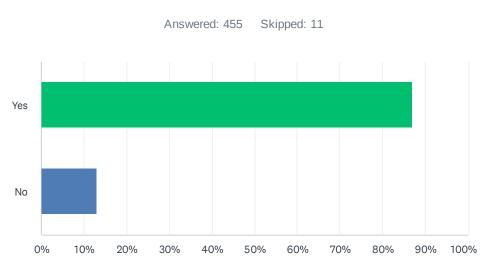
ANSWER CHOICES	RESPONSES	
Yes	80.49% 3	863
No	19.51%	88
TOTAL	4	51

Q4 On South Road (Rt. 83, south of Main Street) from Main Street south to Geissler's supermarket.



ANSWER CHOICES	RESPONSES
Yes	87.31% 399
No	12.69% 58
TOTAL	457

Q5 On South Road (Rt. 83) from Main Street (Rt. 190) south to Field Road:

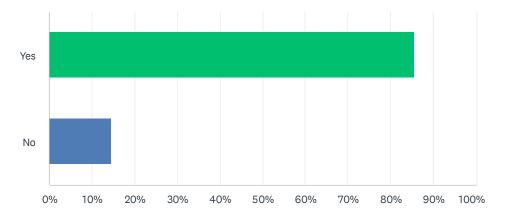


ANSWER CHOICES	RESPONSES	
Yes	87.03% 396	3
No	12.97% 55	Э
TOTAL	455	ō

Q6 On Field Road from South Road (Rt. 83) to the Field Road Park Complex:

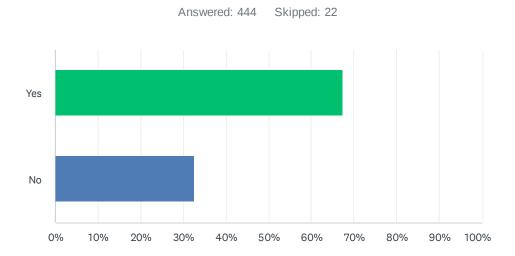
Answered: 451 Skipped: 15

Somers Sidewalk Survey



ANSWER CHOICES	RESPONSES
Yes	85.59% 386
No	14.41% 65
TOTAL	451

Q7 On Springfield Road (Rt. 83, north of Main Street) from the end of the existing sidewalk across from DG Graphic north to Michele Drive:

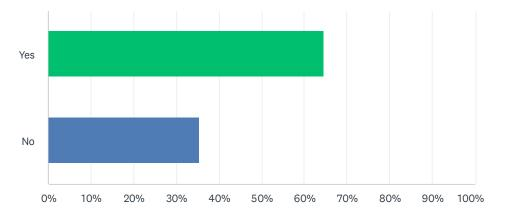


ANSWER CHOICES	RESPONSES	
Yes	67.34%	299
No	32.66%	145
TOTAL		444

Q8 On Battle Street north from Center Cemetery to Turnpike Road:

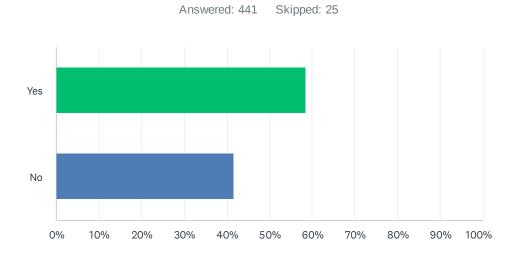
Answered: 450 Skipped: 16

Somers Sidewalk Survey



ANSWER CHOICES	RESPONSES	
Yes	64.67%	291
No	35.33%	159
TOTAL		450

Q9 On Main Street, east from Eleanor Road to Scully Road:



ANSWER CHOICES	RESPONSES	
Yes	58.50%	258
No	41.50%	183
TOTAL		441